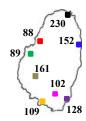


SVG MONTHLY CLIMATIC BU LLETIN



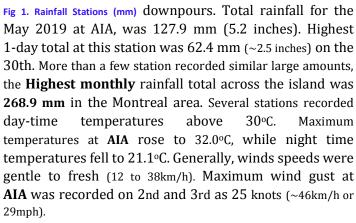
Volume 8 Issue 5 May 2019

HIGHLIGHTS: Subtropical Storm Andrea formed May 20, 2019. It is 5th consecutive year with storm named before official start of the Atlantic Hurricane season. Atlantic and Caribbean Basin's Hurricane season runs from June to November. NOAA's Climate Prediction Center predicting a near-normal 2019 Atlantic hurricane season. Weak El Niño expected to continue..Rainfall initially low, expected to increase as wet season progresses. No drought concern for SVG. View various bulletins issued by the Caribbean Regional Climatic Centre (Health, Agricuure, Tourism etc.) Read/View the Caribbean Agro-Climatic bulletin of CariSAM and national bulletins.



May 2019 Summary

Hot, dry and hazy conditions persisted across **SVG** for most of May. There were 23 days where rainfall was less than 1mm, which included a 2 week dry spell from the 8th - 22nd. It was not until the last four (4) days of May were these dry conditions were eased. Tropical waves and unstable conditions cloudiness generated occasional moderate to heavy showers which drenched some areas, while others received little to no rainfall. There were reports of thunderstorms in some areas. On May 30th, SVG was placed under a flood watch due to heavy



Min. Temp. Max. Temp. Rainfall Station - Location (°C) (° C) (mm) Argyle Int'l - Airport 127.9 32.0 21.1 E.T Joshua-Arnos Vale 108.6 n/a n/a **Belle Isle** 89.4 30.7 21.2 23.5 Rabacca 152.0 32.1 Richmond 87.7 n/a n/a Rivulet Climo. 101.6 30.6 22.7

233.3

30.5

Table 1. May 2019 Rainfall and Temperatures across SVG

Dallaway

National Temperature Outlook: June -August 2019 SVG:

Air Temperature: Day and night time temperatures expected to become warmer than usual

Sea Surface Temperatures (SSTs): expected to increase to slightly above average.

National Rainfall Outlook: June - August 2019 SVG:

- Rainfall expected to be as dry as usual or drier.
- Frequency of wet-spells and wet-days initially low, expected to increase as season progresses.

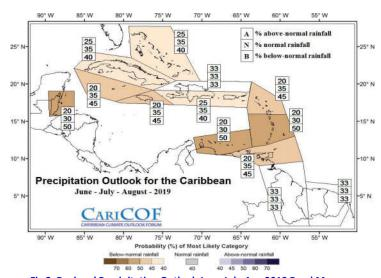


Fig 2. Regional Precipitation Outlook Jun - Jul - Aug 2019 $\underline{\text{Read More}}$

The 2019 Atlantic and Caribbean basin wet/hurricane season has already began. As expected around this time, increased Inter-Tropical Convergence Zone (ITCZ) activity, tropical waves, disturbances, depressions and storms are likely to result in frequent rainfall occurrence that could cause disruptions to outdoor activities.

Remember it only takes one storm, Be Prepared!

Moon Phases 2019:				
June	NM 3th	FQ 10th	FM 17th	LQ 25th
July	NM 2th	FQ 9th	FM 16th	LQ 24th
August	NM 31st	FQ 7th	FM 15th	LQ 23rd

Disclaimer: The St. Vincent and the Grenadines Meteorological Services makes no warranties, either expressed or implied, concerning the accuracy, completeness, reliability, or suitability of the forecast or outlook contained in this document, and will NOT be liable for any actions taken in reliance thereon.

The information may be used freely by the public with appropriate acknowledgement of its source, but shall not be modified in content and then presented as original

23.0